Venice Community Plan and Local Coastal Program Update

SOUTHWEST VENICE & VENICE CANALS PUBLIC MEETING – FEBRUARY 7, 2024

Community Plan and Local Coastal Program Ad Hoc Committee of the Venice Neighborhood Council

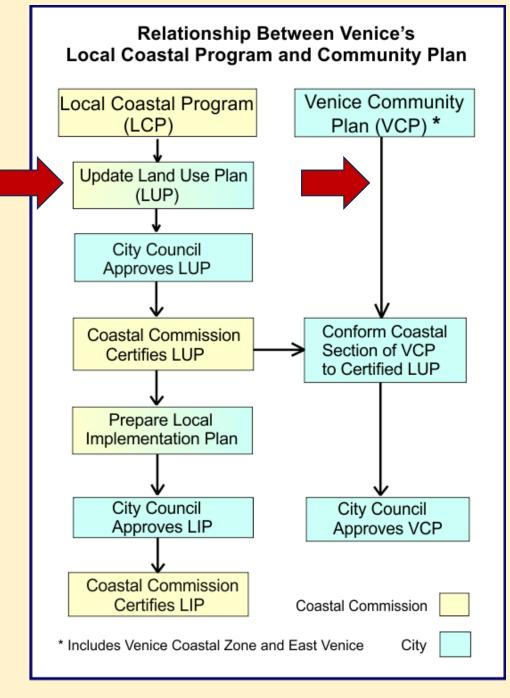
The purpose of this meeting is to listen to your opinions.

We will take down for each speaker the points you make.

 You may fill out the Preference Survey now, during this meeting, or on-line at home in February. Please fill out the Survey only once.

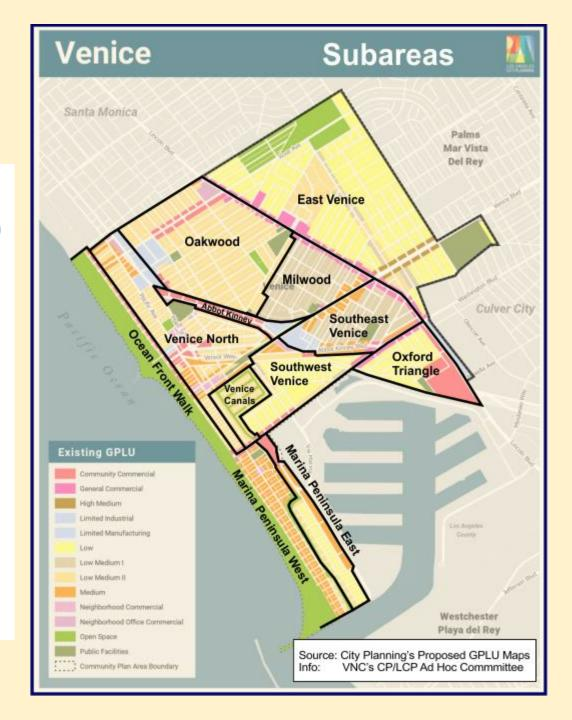
Steps in Updating The Plans:

- City Planning has already started updating the 2004 Venice Community Plan, releasing a draft this past August.
- It is also working with an Advisory Group on all Westside Los Angeles community plans.
- The VNC wants to obtain stakeholder feedback and opinions as a basis for its input into the City's planning process.



Steps in This Process

- Introductory explanation of process, schedule, and Survey. (Jan 10th & 17th)
- Weekly neighborhood-byneighborhood public meetings for public input. (Jan 24th–March 11th)
- "Preference Survey" (on-line through VNC's email list) and at meetings.
- Sharing of Findings. (April)
- Draft Recommendations for Public Review & VNC approval. (April - May)



Existing Zoning of Venice Specific Plan and Land Use Plan

Height Limits:

Southwest Venice:

25' with flat roof

30' with sloped roof

Venice Canals:

30' with additional setback requirements

Density Limits (exc. ADUs):

SFR = 1 unit

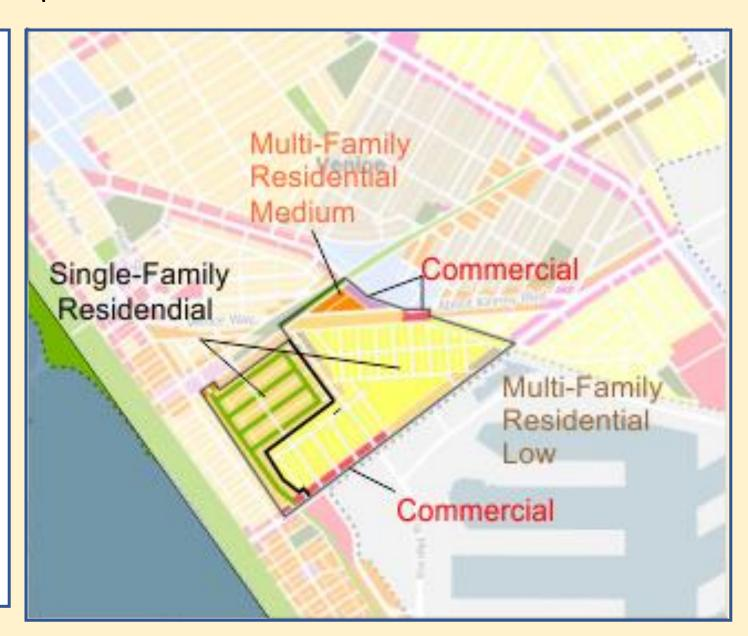
MFR:

2 units if lot <4,000 SF

MFR-Med: 1 units/1,200 SF

No Floor Area Ratio (FAR) Limits

Land Use Plan includes mass, scale and character protections, and yard requirements.



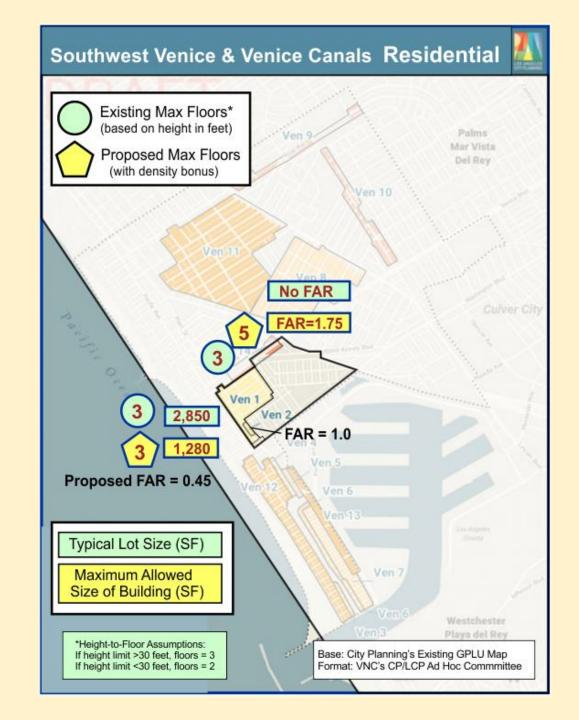
Proposed Residential Zoning Changes

Venice Canals:

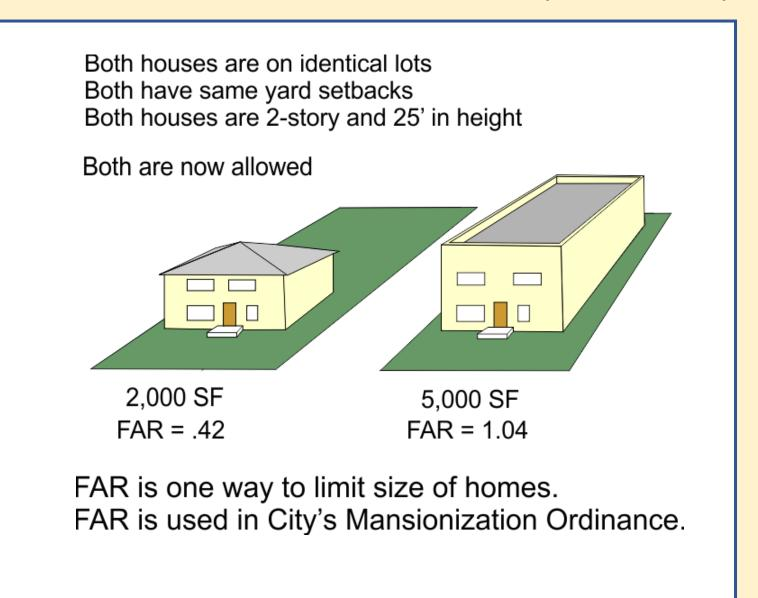
- Height limit rises to 33' (three floors)
- New FAR = 0.45(?)
- New FAR = 1.0 along a portion of east side of Grand Canal

Southwest Venice:

- Along south Venice, height limit increases to 5 floors and an FAR= 1.75
- No FAR is shown in SFR-Low area but needs to be.

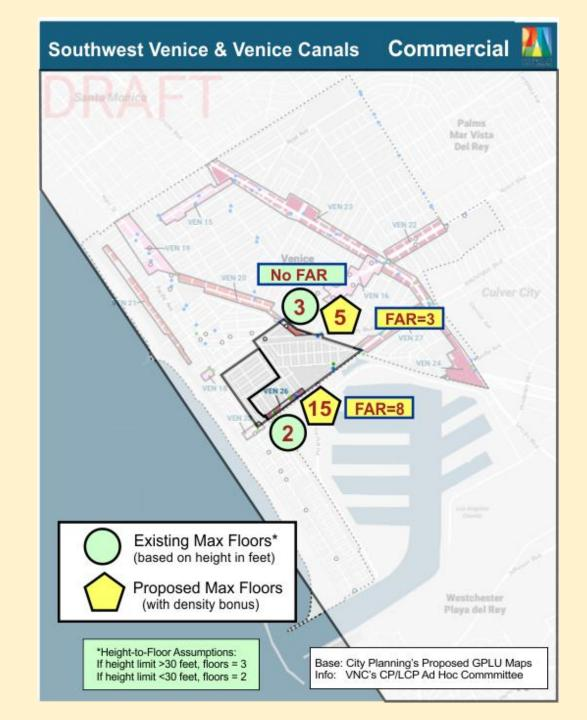


What is Floor Area Ratio and Why Is It Important?



Proposed Commercial (Residential/Commercial) Zoning Changes

- 5-story building heights (with bonus) along Abbot Kinney Blvd. south of Venice Blvd. to Washington Way. FAR=5.
- 15-story building heights (with bonus) along north side of Washington Blvd. between Beach Ave. and Strong Ave. FAR=8.



This building is in this section of Venice and is 11(?) stories.

It is a mixed-use residential/commercial structure.



Summary

Existing Situation:

 All land uses limited to 30' in height

No Floor Area Ratios (FARs)

Proposed Changes:

• Height limits raised for Commercial land uses and within Canals (to 33').



- FAR limits set for Venice Canal and multi-family-zoned properties.
- No FAR limits established for SFR-Low land uses!

The End

Existing Zoning

Mostly Single-Family Residential:

- Yellow area is zoned "SFR Low"
- There are small areas of SFR-Low Medium I (tan).
- Venice Canal (light orange) area is zoned "SFR – Low Medium II.
- There is MFR (orange) zoning along parts of south Venice Boulevard.
- And there is higher-density MFR-Community Commercial (red) zoning along parts of Washington Boulevard.

